

## Draft LEP 2013 Amendment 108 Station St, Wentworthville Land Zoning

		_	
LAND ZONING  Neighbourhood Centre	B1	Low Density Residential	R2
Local Centre	B2	Medium Density Residential	R3
Mixed Use	B4	High Density Residential	R4
Business Development	B5	Public Recreation	RE1
Enterprise Corridor	B6	Private Recreation	RE2
Business Park	B7	Infrastructure	SP2
Environmental Conservation	E2	Unzoned Land	UL
General Industrial	IN1	SEPP (Major Development) 2005	MD
Light Industrial	IN2	SEPP (Western Sydney Employment Area) 2009	WSE



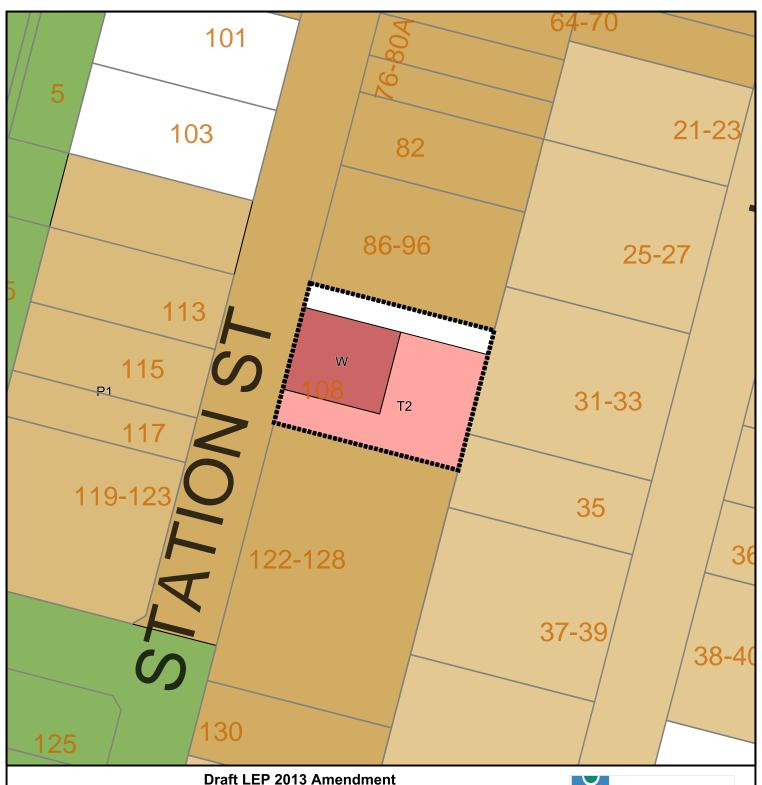
Print Date: 13/10/2015 Scale 1: 1000




.....

108 Station St, Wentworthville

All rights reserved. Copyright is reserved throughout. No part of this publication may be reproduced, modified, copied, republished, or distributed to a third part without the express permission of Holroyd City Council (HCO). Cadastral data (updated by HCO) is the property or NSW Land and Property Information (LP), AUSIMAGE 2014 conurbation is the property of Sinclair Knight Merz 2014 (KMM). The information provided in this publication is current as at the publication are provided spensel information and yand should not be relied upon for the purpose of contract, or other financial purposes and HCC accepts no responsibility for any incident arising from any inaccuracy.



## Draft LEP 2013 Amendment 108 Station St, Wentworthville Height of Buildings





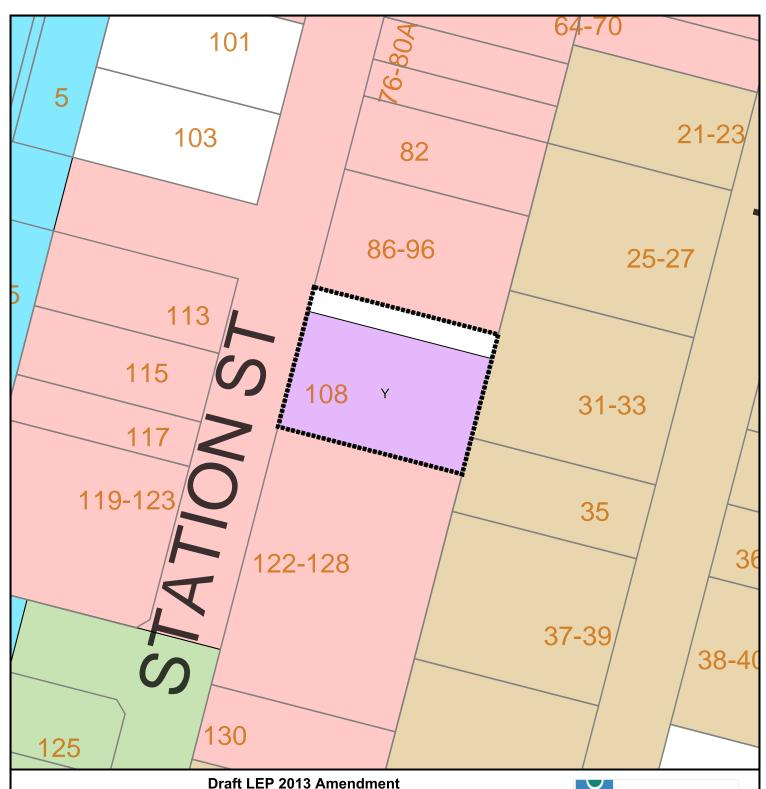
Print Date: 13/10/2015 Scale 1: 1000





108 Station St, Wentworthville

All rights reserved. Copyright is reserved throughout. No part of this publication may be reproduced, modified, copied, republished, or distributed to a third part without the express permission of Holroyd City Council (HCO). Cadastral data (updated by HCO) is the property or NSW Land and Property Information (LP), AUSIMAGE 2014 conurbation is the property of Sinclair Knight Merz 2014 (KMM). The information provided in this publication is current as at the publication are provided in this publication provides general information only and should not be relied upon for the purpose of contract, or other financial purposes and HCC accepts no responsibility for any incident arising from any inaccuracy.



## Draft LEP 2013 Amendment 108 Station St, Wentworthville Floor Space Ratio

AB

AC

AD

Area A Area B 7.5

8.5

9

Maximum Floor Space Ratio (n:1)					
D	0.5	U1	2.5		
Н	0.7	U2	2.8		
K	0.85	V	3		
N	1	W	3.5		
Р	1.2	X	4		
S1	1.5	Υ	4.5		
S2	1.8	<b>Z1</b>	5		
T1	2	<b>Z2</b>	5.5		
T2	2.2	AA1	6		
T3	2.4	AA2	6.5		



Print Date: 13/10/2015 Scale 1: 1000



3.....

108 Station St, Wentworthville

All rights reserved. Copyright is reserved throughout. No part of this publication may be reproduced, modified, copied, republished, or distributed to a third part without the express permission of Holroyd City Council (HCO). Cadastral data (updated by HCO) is the property or NSW Land and Property Information (LP), AUSIMAGE 2014 conurbation is the property of Sinclair Knight Merz 2014 (KMM). The information provided in this publication is current as at the publication are provided spensel information and yand should not be relied upon for the purpose of contract, or other financial purposes and HCC accepts no responsibility for any incident arising from any inaccuracy.