

PLANNING PROPOSAL



Wentworthville Centre Revitalisation Project

November 2017 updated January 2018 updated February 2019 updated April 2019

CONTENTS

TO WHICH THIS PLANNING PROPOSAL APPLIES	4
ENT PLANNING CONTROLS	
NG PROPOSAL 12	8
TIVES OR INTENDED OUTCOMES	
TIVES ON HATEHADED GOT COMICS	12
NATION OF PROVISIONS	12
Key Amendments to Strategy reflected in Planning Proposal	12
Need for the Planning Proposal	14
State and Commonwealth interests	30
NG	32
UNITY CONSULTATION	32
CT TIMELINE	33
	Key Amendments to Strategy reflected in Planning Proposal Proposed Holroyd LEP 2013 Amendments Holroyd Development Control Plan 2013 FICATION Need for the Planning Proposal Relationship to strategic planning framework Environmental, social and economic impact State and Commonwealth interests NG UNITY CONSULTATION

1 INTRODUCTION

The Wentworthville Centre (the Centre) is one of Cumberland's key town centres, located close to Westmead Health and Education Precinct and the Parramatta CBD. The Centre is approximately 9.7 hectares in size and is highly accessible via the Great Western Highway, Cumberland Highway, M4 Motorway, Wentworthville Railway Station and the Liverpool to Parramatta Transitway. Refer to Figure 1.

In 2013, the former Holroyd City Council was successful in achieving grant funding under the NSW Government's Planning Reform Fund Program to facilitate the urban renewal and economic revitalisation of the Centre and to provide the planning framework to deliver redevelopment focused in this area.

The grant provided Council the opportunity to engage specialists to undertake a number of studies in the areas of Urban Design and Built Form Modelling; Economic Feasibility; Traffic and Transport Modelling; and Place Audit.

In 2015, the findings of the abovementioned studies resulted in the formulation of the *Wentworthville Planning and Place Making Strategy* (**the Strategy**). The vision was to create a progressive, colourful, vibrant and engaging local centre that is comfortable and well connected to the surrounding area and facilities. The Strategy recommended a range of urban design and new planning controls including increases to building height and floor space ratios (FSRs) and the introduction of new bonus provisions within the Centre.

To achieve the revitalisation envisaged, Council has:

- Consulted with the community to identify a shared vision for the future;
- Examined the challenges and opportunities for the Wentworthville Centre;
- Identified the opportunities and priorities for the revitalisation and renewal of the Centre;
 and
- Formulated the framework for delivering the desired improvements and growth.

Following community consultation, on 3rd August 2016 Council endorsed the Cumberland Independent Hearing and Assessment Panel's (IHAP) recommendations to adopt the Strategy with amendments and prepare a planning proposal. In addition, it was resolved to introduce additional development controls to assist achieve the Strategy's key outcomes. This will be implemented through a revision of Holroyd Development Control Plan 2013.

On 19 December 2018, Council resolved to proceed with a full (traffic) bypass of the Wentworthville town centre. This decision supports improved outcomes for the town centre and the community, notably through providing a longer term approach traffic management, and to enhance the pedestrianisation, and improve amenity and urban design outcomes of Dunmore Street.

1.1 LAND TO WHICH THIS PLANNING PROPOSAL APPLIES

The Centre lies south of the Wentworthville Railway Station, generally bounded by The Kingsway to the north, Perry Street to the south, Lane Street to the east and the Cumberland Highway to the west. It also includes additional sites on the fringe namely 79-81 and 88 Dunmore Street to the west of Cumberland Highway, and Council's Library and Community Centre site at 2-14 Lane Street. Refer to Figure 1.

The Centre is characterised by single and two storey commercial shops and shoptop housing dating back to the 1960s - 1980s, interspersed by a mix of 4-6 storey buildings on Dunmore Street, Station Street and Lane Street. Its built form comprises fine-grained retail along Station Street, big-box retail on Dunmore Street and low-rise buildings on individual lots on the majority of sites.

Properties at 42-44 Dunmore Street (Wentworthville Mall: PP_2016_HOLRO_005_00) and 108 Station Street (PP_2015_HOLRO_005_00) are excluded from this Planning Proposal as both are the subject of separate planning proposals with individual Gateway determinations. Refer Figure 1 below.



Figure 1: Location and context of Planning Proposal

1.2 WENTWORTHVILLE PLANNING AND PLACE MAKING STRATEGY

The Wentworthville Planning and Place Making Strategy was publicly exhibited in 2015 with the view of working with the community to identify a shared vision for the future renewal of the Town Centre and decide a framework to implement improvements. One hundred and twenty one (121) submissions were received with over 100 people attending information sessions. Approximately 80% of submissions received supported the aims and objectives of the Strategy recognising the need to amend relevant planning controls in order to revitalise the Centre.

The key elements of the Strategy's Structure Plan were:

- A mid-rise scale (8 storeys)
- Taller buildings located in strategic locations to reinforce key entries, the core of the centre and where significant public domain improvements were to occur;
- Lower heights on Dunmore Street (north) to maintain solar access;
- Transition of building heights to surrounding lower density residential areas;
- Creation of 3 new public spaces- a linear plaza on Dunmore Street, a plaza at the eastern
 end of Dunmore Street linked to the library and civic hub and an open-air pedestrian link
 between the railway station and Dunmore Street;

- Expansion of Friend Park by relocating existing child care centre to another Council site;
- Improved traffic management through and around the Centre and the introduction of a partial traffic bypass;
- Revised parking rates;
- Improved circulation and pedestrian amenity;
- Additional commercial floor space through a new bonus incentive;
- Facilitating public art opportunities.

The exhibited Strategy proposed two (2) built form options for consideration based on the Urban Design and Built Form Modelling undertaken by consultants, *Architectus*. Refer to Table 1. Following the community consultation period, Council resolved on 3rd August 2016 to adopt Option 2 as the basis of the Planning Proposal subject to height and FSR amendments and new bonus provisions for design excellence and commercial floor space at first floor.

The adopted Strategy is illustrated in Figure 2 with Figure 3 showing an indicative image of the renewed Centre under adopted Option 2 with a predominant mid-rise height of 8 storeys across the Centre with strategically placed towers of 12-18 storeys.

At its meeting of 19 December 2018, Council resolved to proceed with the full bypass option of the exhibited Strategy. This December resolution surpasses Council's previous resolution which involved a partial bypass option. Further information on the bypass options, Council's decision to now proceed with the full bypass option, and the implications of this full bypass is included in this Planning Proposal (in particular sections 2.2 and 2.3.3).

Table 1: Summary of proposed built form options

CRITERIA	OPTION 1 (Not Adopted)	OPTION 2 (Adopted 2016 and amended 2018 to include full bypass rather than partial bypass)
Height -predominant	8 storeys	8 storeys
Height – core of centre	8 towers of 12-13 storeys	6 towers of 12-13 storeys 3 towers of 17-18 storeys
Height – Dunmore Street (South)	6 storey (23m) height zone	6 storeys (23m) height zone
Height - transition	4 - 5 storeys (17-20m)	5 storeys (20m)
FSR – core of centre	3:1 - 4:1+	3:1 – 4.5:1+
FSR – fringe of centre	2.2:1 - 3:1	2.2:1 – 3:1
FSR -bonus - commercial floor space	0.5:1 – for towers providing 1 st floor commercial	0.5:1 – for towers providing 1st floor commercial
Built form - general	4 storey street wall	5 storey street wall
Dwelling yield	2,150 total (1,600 over 20 years)	2,500 total (1,800 over 20 years)

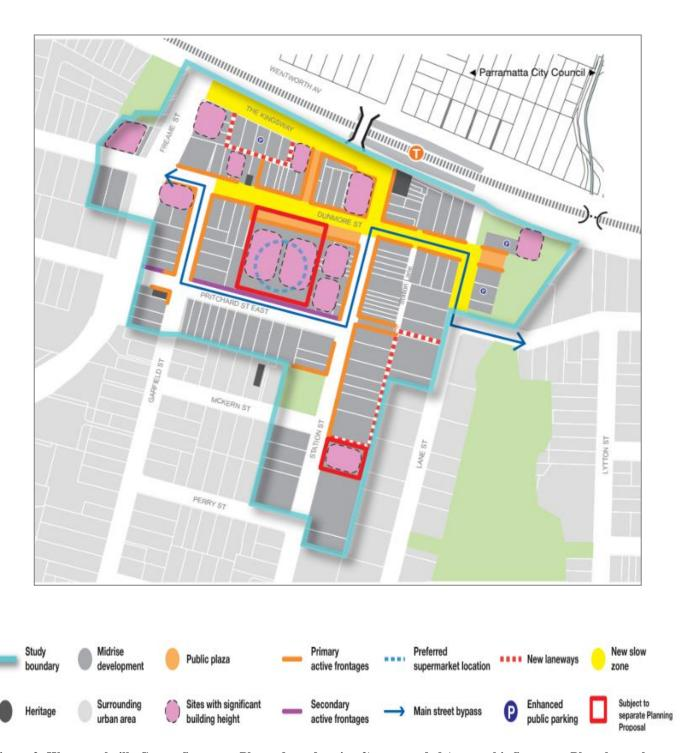


Figure 2: Wentworthville Centre Structure Plan adopted option 2) as amended (note – this Structure Plan shows the partial bypass which has since been superseded by the full bypass option.




Figure 3: Adopted Built Form 'Option 2' of Strategy

1.3 CURRENT PLANNING CONTROLS

Holroyd Local Environmental Plan 2013

a) Zoning

The Centre is currently zoned B2 Local Centre with the exception of Friend Park which is zoned RE1 Public Recreation. Refer to Figure 4.

The objectives of a B2 zone are:

- To provide a range of retail, business, entertainment and community uses that serve the needs of people who live in, work in and visit the local area.
- To encourage employment opportunities in accessible locations.
- To permit residential development that is complementary to, and well-integrated with, commercial uses.

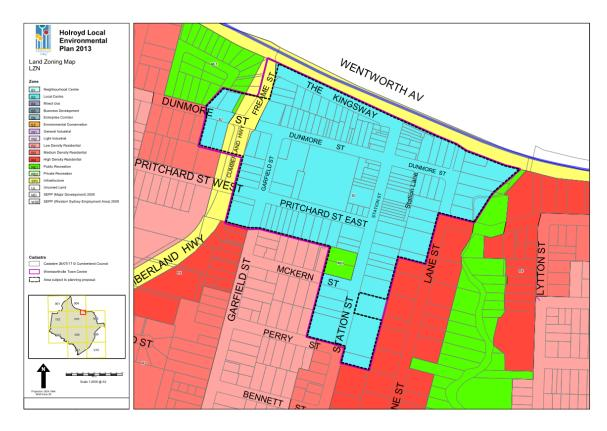


Figure 4: Current land use zoning - Holroyd LEP 2013

b) Height of Buildings

Clause 4.3 of Holroyd Local Environmental Plan 2013 provides that the height of a building on any land should not exceed the maximum height for the land on the Height of Buildings Map.

The maximum permissible height across the Centre ranges from 10 metres to 20 metres. Refer to Figure 5.

The respective Planning Proposals for 42-44 Dunmore Street propose increasing maximum building heights from 23 metres to between 30 - 62 metres and from 20 metres to 29 - 41 metres for 108 Station Street.

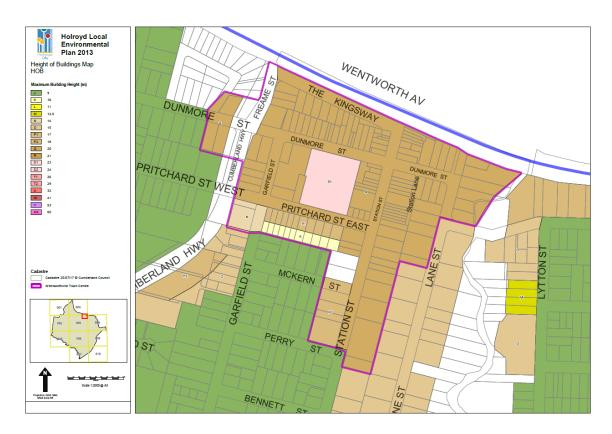


Figure 5: Current Height of Buildings map extract - Holroyd LEP 2013

c) Floor Space Ratio

Clause 4.4 of Holroyd Local Environmental Plan 2013 provides that the floor space ratio on any land should not exceed the maximum floor space ratio for land on the Floor Space Ratio Map.

The maximum permissible floor space ratio across the Centre ranges from 1.5:1 to 2.2:1 as detailed in Figure 6 with the exception of 42-44 Dunmore Street (Wentworthville Mall) that has a current FSR of 2.4:1 and Council's Community/Library site (2-14 Lane Street) that has no existing FSR controls.

The respective planning proposals for 42-44 Dunmore Street propose increasing the maximum 2.4:1 FSR to 4:1 (maximum 6:1 with bonuses) and from 2.2:1 to 4.5:1 (no bonus) for 108 Station Street.

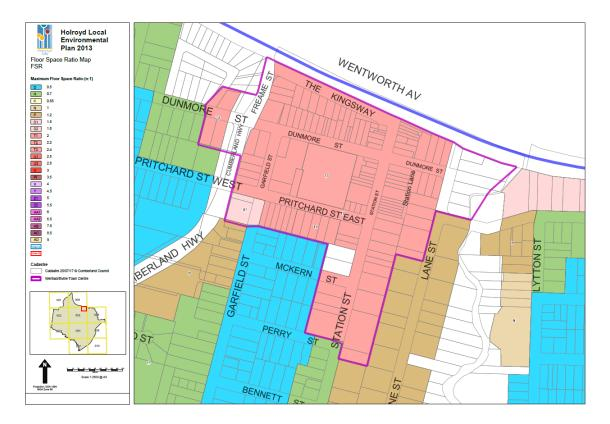


Figure 6: Current Floor Space Ratio map extract - Holroyd LEP 2013

d) Heritage Items

Within the Centre, the following four (4) heritage items are located as shown in Figure 7:

- single storey post office at 63 Dunmore Street (item I108);
- shops at 2-4 and 6-8 Station Street adjacent the rail station (items I138 and I139);
- corner shop on the south-west corner of Garfield Street and Pritchard Street East (item I126);

Three additional items are located on the fringe of the Centre namely:

- Wentworthville Railway Station (item I140);
- Wentworthville Memorial Fountain on The Kingsway in front of the railway station. (item I141)
- Presbyterian Church at 5a McKern Street (Item I136)

The above mentioned heritage items are to be retained and respected in the context of future redevelopment in the Centre with heritage shopfronts to be incorporated within redeveloped sites. This Planning Proposal does not amend the Centre's heritage listings.

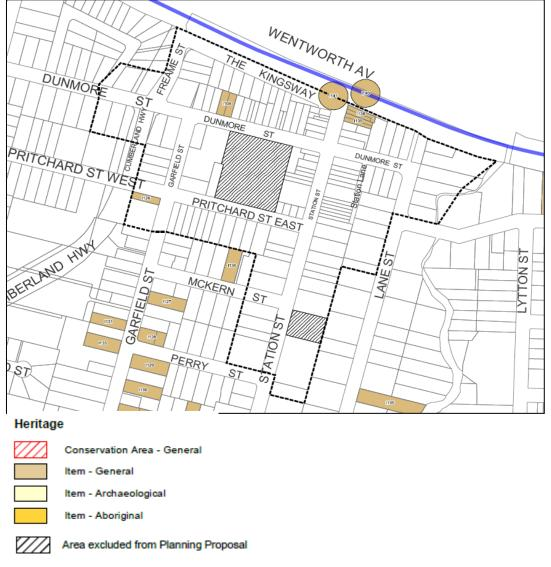


Figure 7: Current Heritage items map extract - Holroyd LEP 2013

2 PLANNING PROPOSAL

Section 55 (2) of the Environmental Assessment & Planning Act 1979 outlines the contents of a planning proposal, namely:

- Part 1 Objectives or intended outcomes
- Part 2 Explanation of provisions
- Part 3 Justification
- Part 4 Community consultation

2.1 OBJECTIVES OR INTENDED OUTCOMES

The objectives or intended outcomes of the proposed amendments to Holroyd LEP 2013 are:

- To meet community expectations to renew and revitalise the Wentworthville Centre;
- To implement flexible planning controls to assist in facilitating the renewal and overcome economic challenges facing the Centre;
- To promote Wentworthville as a potential supportive health and medical precinct to Westmead;
- To increase the opportunity for the provision of high quality commercial floor space;
- To introduce new design excellence provisions as a means of improving the architectural standard of new buildings;
- To provide the necessary infrastructure and public domain works commensurate with a renewed and expanded Centre; and
- To improve pedestrian linkages and traffic circulation throughout the Centre.

2.2 **EXPLANATION OF PROVISIONS**

2.2.1 Key Amendments to Strategy reflected in Planning Proposal

Following public exhibition of the Strategy and consideration of submissions Council adopted a number of amendments which included inter alia:

- a) **79-81 Dunmore Street** a "Gateway" site suitable for more intensive development (i.e. increased FSR and height);
- b) **6-18 Pritchard St East & 113-123 Station St** sensitively located sites adjoining low density residential which warranted reduced heights and increased rear setbacks;

In order to comply with standard LEP formatting it has been necessary to:

- a) Replace the range of FSRs as exhibited in the Strategy with a specific base FSR for each site; and,
- b) Translate the Height of Buildings Map referred to in the Strategy from number of storeys into metres.

On 19 December 2018 Council resolved to proceed with the full (traffic) bypass option of the exhibited Strategy, and not the partial bypass as within the adopted Strategy. Per the indicative design of this full bypass, six (6) properties have been identified for acquisition to facilitate a new intersection configuration at Station Street / Pritchard Street and a new road (segment) as part of the bypass. These properties are now identified on the LRA map (for the proposed LEP

amendment) and other aspects of the full bypass option are addressed within this Planning Proposal.

2.2.2 Proposed Holroyd LEP 2013 Amendments

The amendments are:

- 1. Amend the **Height of Building Map** (Sheet HOB_004 and HOB_005) ranging from 10 to 20 metres up to 17 to 53 metres.
- 2. Amend the **Floor Space Ratio Map** (Sheet FSR_004 and FSR_005) ranging from 1.5:1 to 2.2:1 up to 2:1 to 4.5:1 (excluding bonuses) and to identify 'Area C' on the Map.
- 3. Amend the zoning in the Land Use Zoning Map (Sheet LZN_005) as follows:
 - a. on part of 21 Station Street, Wentworthville from B2 Local Centre Zone to SP2 Infrastructure Zone in order to extend the 'Dunmore Street Plaza'.
 - b. on six (6) properties at 48-50 and 53 Station Street from B2 Local Centre zone to SP2 Infrastructure Zone in order to facilitate an intersection upgrade and new road (segment) associated with the full (traffic) bypass.
- 4. Amend the Land Reservation Acquisition Map (Sheet LRA_005) as follows:
 - a. on part of 21 Station Street, Wentworthville to Local Road Widening (SP2) in order to extend the 'Dunmore Street Plaza'.
 - b. on six (6) properties at 48-50 and 53 Station Street to Local Road Widening (SP2) in order to facilitate an intersection upgrade and new road (segment) associated with the full (traffic) bypass.
- 5. To **introduce Design Excellence** to certain areas in the Wentworthville Centre as indicated on the Design Excellence map (refer 6 below) with bonus FSR of up to 0.5:1 and height bonus of up to 10% awarded to developments exhibiting Design Excellence.
- 6. Amend the **Design Excellence Map** (Sheet DEX_005) to encompass specific areas within the Wentworthville Centre, to be shown as 'Area 3'.
- 7. Introduce a 'Satisfactory Arrangements' clause for public infrastructure. More than likely this will be added to Part 6 of the LEP.
- 8. Provision of **commercial FSR bonus**. Introduce a floor space ratio bonus of up to 0.5:1 where commercial premises or a health services facility are provided on the entire first floor on land that permits building heights greater than 30 metres. This bonus FSR may not converted to residential floor space. The bonus is to enable the Centre to expand its role in providing complimentary employment to Westmead and Parramatta.

This will be achieved by the insertion of a new clause after the proposed clause 6.12 to read as follows:

6.13 Bonus floor space ratio available for development to certain land within the Wentworthville Centre

- (1) This clause applies to certain land within the Wentworthville Centre identified as "Area C" on the Floor Space Ratio Map.
- (2) A building on land to which this clause applies that is eligible for additional floor space under clause 6.11 (Design Excellence) is also eligible for additional floor space up to 0.5:1 to be determined by the consent authority and is wholly on land:
 - a) that permits building heights greater than 30 metres; and
 - b) where the entire first floor within the area of land greater than 30 metres in height is used for the purposes of commercial premises or a health services facility;

(3) Conversion of any floor space approved under subclause 6.13(2) to residential accommodation floor space is prohibited under this Plan.

[Note: To be consistent with the Wentworthville Planning and Place Making Strategy's key action plans, the term 'health services facility' has been included in addition to 'commercial premises' as qualifying for the floor space bonus. This will assist in enticing medical and health related tenants to the Centre due to its close proximity to the Westmead Health and Educational Precinct. This is also consistent with the commercial floor space bonus that can already be achieved for such uses on the Wentworthville Mall site at 42-44 Dunmore Street as identified in the Holroyd LEP 2013.

2.2.3 **Holroyd Development Control Plan 2013**

In addition to the LEP amendments, Council resolved on 3rd August 2016 to prepare a revised DCP consistent with the Strategy. Section 3 'Wentworthville Centre' of Part 'L' Holroyd Development Control Plan 2013 will be amended to include the following new development controls:

Building frontage

- Awning depth
- Street wall heights and upper storey
 Parking rates setbacks

Side setbacks

- Fine grain shopfront
- Primary secondary active and frontages
- Building facade design
- Safety by design

Landscape setbacks

Vehicular access

Site through links

Green walls and landscaping

2.3 JUSTIFICATION

Need for the Planning Proposal

Q1: Is the Planning Proposal a result of any strategic study or report?

Yes. The Planning Proposal specifically implements the findings and recommendations of the Wentworthville Planning and Place Making Strategy adopted by Council on 3rd August 2016. The Strategy (partly funded by the Department of Planning and Environment) aims to facilitate urban renewal and ultimately the revitalisation of the Centre through the preparation of economic, traffic and transport, urban design modelling and community consultation. Refer to Section 1.2 for further details. The Planning Proposal is to also implement the full (traffic) bypass as resolved by Council on 19 December 2018. The full bypass will provide a longer term traffic management approach for the centre, and to improve the outcomes of the Dunmore Street pedestrian plaza and its environs for the community.

Q2: Is the Planning Proposal the best means of achieving the objectives or intended outcomes, or is there a better way?

Yes. A Planning Proposal is the appropriate and most effective means of amending Holroyd LEP 2013 and subsequently achieving the endorsed recommendations of the Strategy and resolutions of Council. The amendments pertain to FSR and height of buildings, both of which are regulated through LEP mechanisms, and the acquisition of land. It also ensures the Centre's future revitalisation is supported by the necessary statutory amendments and economic justification to provide certainty to Council and affected stakeholders, to improve the outcomes for Dunmore Street and its plaza for the community, and better support the movement of traffic through the centre as a longer term approach. A consolidated Planning Proposal also eliminates the need for site specific planning proposals and ensures consistency at the implementation stage.

2.3.2 Relationship to strategic planning framework

Q3: Is the Planning Proposal consistent with the objectives and actions of the applicable regional or sub-regional strategy?

A Plan for Growing Sydney is NSW's principal strategic plan to guide the future growth and development of the Sydney Metropolitan Region over the next 20 years.

To achieve this vision requires all stakeholders to share a common purpose - to develop a competitive economy with world-class services and transport; to deliver greater housing choice to meet changing needs and lifestyles, to create communities that have a strong sense of wellbeing; and to safeguard the environment.

The Planning Proposal is consistent with the aims and objectives of the Plan by:

- Providing a significant number of new jobs and dwellings (i.e. 1,150 new jobs and 2,500 dwellings) in an area that is highly accessible and within close proximity to Westmead and Parramatta;
- Stimulating the redevelopment of a strategically located Centre (close to Parramatta) that will provide new opportunities for additional commercial, retail, recreational and community services thereby creating a more pleasant for people to live, work and play;
- Providing opportunities for Wentworthville to become a support precinct for Westmead's emerging growth as a major health and educational precinct and supporting the future of the primary Parramatta CBD;
- Delivering the necessary infrastructure needed to support the anticipated new growth and urban renewal through the provision of a new plaza in Dunmore Street and improved traffic and pedestrian thoroughfares throughout the Centre;
- Introducing greater flexibility in the application of statutory planning controls and promoting economic viability as a means of meeting market demands;
- Improving housing choice and affordability by providing a broad mix of dwelling types and sizes.

West Central District Plan

The *Plan for Growing Sydney* is supported by District Plans. The Wentworthville Centre is located within the West Central District Plan.

The West Central District Plan seeks to implement a strategic and integrated approach to managing Greater Sydney's growth by linking State and regional level aspirations with LEPs, aligning land use decisions and infrastructure planning, and monitoring and reporting on the Plan's implementation.

At a more local level, a primary focus of the Plan is to promote significant infrastructure investment and growth with Parramatta identified as Sydney's second CBD. This Planning Proposal will have a catalytic effect on economic investment in Wentworthville through the revision of development incentives.

The Centre's revitalisation is consistent with the key priorities identified in the Plan by supporting Parramatta's role as a major commercial business centre and encouraging employment growth within the region. It also increases the available number of apartments in the Centre, thereby improving housing choice and affordability.

Wentworthville Planned Precinct

On 1st June 2017, Wentworthville was announced along with 15 other key locations as a Priority Precinct, subsequently re-termed to Planned Precinct, by the Department of Planning and Environment (DPE). The Planned Precincts were earmarked as areas generally located around transport corridors or strategic centres which have broad social, economic and environmental significance for the community.

The DPE is aware of the progress of this Planning Proposal and supports its continuation, separate to the Planned Precinct project, on the basis that its outcomes will:

- Provide better planned housing and jobs close to public transport, shops and services;
- Improve infrastructure such as parks, community facilities and road upgrades together with social infrastructure to support community needs;
- Ensure future development is delivered through an agreed design excellence process;
- Provide for affordable housing options;
- Maximise appropriate opportunities for density within the Precinct while complying with the Apartment Design Guide (ADG) and other study requirements in an effort to optimise housing delivery;
- Plan for the provision of activated uses such as restaurants, cafes, retail and other related land uses required to support a highly-walkable, high amenity and vibrant Precinct.
- Inform any future Planned Precinct strategic planning for this centre.

Q4: Is the Planning Proposal consistent with a council's local strategic or other local strategic plan?

Community Strategic Plan

Council's Community Strategic Plan 2017-27 – *Welcome, Belong, Succeed* provides a 10 year strategic vision and planning framework for balancing its commitment to social cohesion, the local economy, the natural and built environments and the wider community. The key strategies relevant to the Planning Proposal are:

- Strategic Goal 1 A great place to live
- Strategic Goal 2 A safe accessible community
- Strategic Goal 3 A clean and green community
- Strategic Goal 4 A strong local community
- Strategic Goal 5 A resilient built environment

The Planning Proposal adheres to these strategies by:

- Facilitating a strategic and rational approach to intensification and growth of the Wentworthville Centre;
- Envisaging a vibrant and engaging local Centre that will be an inviting place to live and shop;
- Ensuring a balance in housing growth and an increase in commercial floor space aligned with market demand;
- Identifying and enhancing opportunities for diverse business growth, investment and employment;

- Facilitating the revitalisation of the Centre and access to services and facilities for the emerging population;
- Expanding and improving infrastructure so that it is well planned, integrated and maintained;
- Promoting investment as an economic catalyst to help motivate land owners;
- Providing a variety of development options in the form of mixed housing types to help drive the urban renewal of the Centre; and
- Improving the public domain for both pedestrian and traffic flows.

Affordable Housing Policy

Council has adopted an Interim Affordable Housing Policy (July 2017), which applies to future development in the Cumberland Local Government Area (LGA), to support the provision of affordable housing in the LGA. A more comprehensive policy is to be prepared that will replace the Interim policy. It is noted that the revised draft Central City District Plan, which covers the Cumberland LGA, also discusses the need for affordable housing to be provided in the District and nominated a target for affordable rental housing.

The Council Policy and the District Plan requirements regarding affordable housing will apply to developments within the Wentworthville Centre.

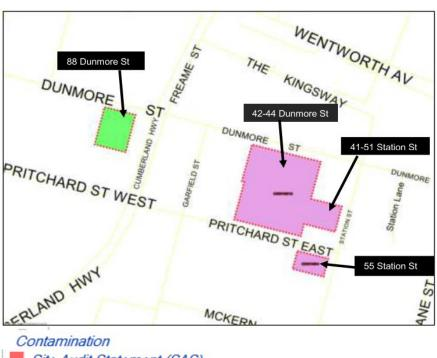
Q5: Is the Planning Proposal consistent with applicable State Environmental Planning Policies?

Most State Environmental Planning Policies (SEPP) are not applicable to this Planning Proposal as land is not being rezoned. Table 2 addresses the relevant policies and their applicability to the Planning Proposal.

Table 2: Consistency with applicable SEPPs

SEPP	Comment
SEPP No. 32 Urban Consolidation (Redevelopment of Urban Land)	The proposal is consistent with the SEPP in promoting the orderly and economic use and development of land – it will enable an increase in housing accommodation and commercial/health/ medical floor space commensurate with market demands, infrastructure, transport and community facilities.
SEPP No. 55 – Remediation of Land	Four (4) property locations referred to in Figure 8, are identified as potentially being contaminated, namely:-
	 42-44 Dunmore St (Wentworthville Mall)
	This is subject to a separate planning proposal recently finalised by Council. A Stage 1 Environmental Site Assessment that was undertaken in preparing the proposal found no obvious sources of contamination, however it did highlight the potential for site contamination from the fill material, on site commercial uses (including dry cleaning and car parking) and hazardous building materials used in the construction of current and former buildings. However, the report recommends the site can be made suitable for the proposed mixed use development.
	88 Dunmore St
	A shoptop housing proposal is now under construction on this site. Contamination issues were addressed at the DA stage.

41-51 & 55 Station St Nos 41-51 are a row of shops one of which includes a dry cleaners. No 55 is a corner service station site. As for these two locations, the planning proposal does not intend to rezone land nor are there any specific uses or activities proposed at this stage. Therefore, it is reasonable that matters of this nature be assessed as part of future Development Applications. SEPP No 65-Design This SEPP aims to improve the design quality of residential flat development Quality of Residential in New South Wales. The proposed LEP and DCP amendments are consistent with and reinforce objectives contained within the SEPP. Detailed Flat Development compliance with SEPP 65 and the ADG will be required to be demonstrated with future development applications. SEPP (Building This SEPP requires residential development to achieve mandated levels of Sustainability Index: energy and water efficiency. The Planning Proposal does not propose to **BASIX) 2004** override the requirements of this SEPP which can be enforced at DA stage. SEPP (Infrastructure) This SEPP aims to facilitate a process for assessing the development of 2007 infrastructure and community assets. It is acknowledged that some utility services and infrastructure require amplification which can be appropriately determined during the assessment of site specific development applications. The Planning Proposal is therefore consistent with this Policy. SEPP (Affordable The Planning Proposal does not contain any provisions that will contradict the application of this SEPP. The SEPP facilitates the provision of affordable Rental Housing) 2009 rental housing, the retention of existing affordable rentals and expands the role of housing providers. It also confirms that commercial and mixed use centres like Wentworthville Centre are appropriately positioned to provide



those in need of housing.

Site Audit Statement (SAS)
General - Site to check
Contamination
Significantly contaminated land

Q6: Is the Planning Proposal consistent with applicable Ministerial Directions (s117 directions)?

The following Directions are considered relevant to this planning proposal.

Table 3: Consistency with section 117 Directions

Section 117 Direction		
Employment and Industrial Zones	Comment	
1.1 Business and Industrial Zones The objectives of this direction are to: a) encourage employment growth in suitable locations, b) protect employment land in business and industrial zones, and c) support the viability of identified strategic centres.	The Planning Proposal encourages employment and economic growth of the Centre and will provide greater flexibility in the delivery of density and building height without reducing the total potential floor space for employment uses within the Centre. The new bonus provisions provide an incentive to achieve greater commercial floor space which will have a positive effect on the Centre's redevelopment potential, employment potential and act as an incentive to property owners to redevelop. Clause 6.10 of Holroyd LEP 2013 also applies to the Centre which ensures active uses are provided at the street level to encourage the presence and movement of people.	
2. Environment and Heritage	Comment	
2.3 Heritage Conservation The objective of this direction is to conserve items, areas, objects and places of environmental heritage significance and indigenous heritage significance.	Four (4) heritage items are located in the Centre, namely: single storey post office on Dunmore Street (item I108); shops at northern end of Station Street adjacent to the rail station (items I138 and I139); corner shop on the south-west corner of Garfield Street and Pritchard Street East (item I126); An additional three (3) items are located on the fringe of the Centre, namely: Wentworthville Railway Station (item I140); Wentworthville Memorial Fountain on The Kingsway in front of the railway station. (item I141) Presbyterian Church at 5a McKern Street (Item I136) The Strategy's Structure Plan which sets the framework for the Centre's future urban form is based in part on the integration with the heritage fabric of the area – subsequently, existing heritage items have been acknowledged as needing to be incorporated into future development schemes e.g. the shops at northern end of Station Street adjacent to the rail station.	

3. Housing Infrastructure and Urban Comment Development 3.1 Residential Zones An estimated 2,500 dwellings are planned for the Centre long term which is consistent with the objectives of this The objectives of this direction are: Direction which will see an increase in residential a) to encourage a variety and choice of densities and a mix of housing types within close housing types to provide for existing proximity to a major public transport node. The increase and future housing needs, in dwelling yields will ultimately generate the need for expanded infrastructure requirements which will be b) to make efficient use of existing achieved through value uplift sharing and Section 94 infrastructure and services and ensure contributions. that new housing has appropriate access to infrastructure and services, The anticipated increase in population will result in the and Centre's infrastructure being more efficiently used with new urban design guidelines introduced as a means of c) to minimise the impact of residential minimising the potential environmental effects of development on the environment and increases in density and scale of development. resource lands. 3.4 Integrating Land Use and Transport The Planning Proposal is consistent with this Direction by encouraging residents who may be employed in The objective of this direction is to ensure Wentworthville or nearby Parramatta to reduce their travel that urban structures, building forms, land times and use public transport or possibly walk or cycle to locations, development designs, work. This may also have a positive benefit on reducing subdivision and street layouts achieve the the number of travel trips (e.g. by car) to and from the following planning objectives: Centre. a) improving access to housing, jobs An increase in the amount of commercial floor space and services by walking, cycling and available within close proximity to Wentworthville Rail public transport, Station could also encourage employers to establish their b) increasing the choice of available businesses in Wentworthville thereby encouraging transport and reducing dependence on potential employees from surrounding centres and cars, reducing car dependency. c) reducing travel demand including the number of trips generated development and the distances travelled, especially by car, d) supporting the efficient and viable operation of public transport services, e) providing for the efficient movement of freight. 4. Hazard and Risk Comment 4.1 Acid Sulfate Soils The Centre is not mapped under Holroyd LEP 2013 as having a probability of containing acid sulfate soils. The objective of this direction is to avoid significant adverse environmental impacts from the use of land that has a probability of containing acid sulfate soils

4.3 Flood Prone Land

The objectives of this direction are:

- a) to ensure that development of flood prone land is consistent with the NSW Government's Flood Prone Land Policy and the principles of the Floodplain Development Manual 2005, and
- b) to ensure that the provisions of an LEP on flood prone land is commensurate with flood hazard and includes consideration of the potential flood impacts both on and off the subject land.

The topography of the Centre is defined by a north-south ridge located between Garfield Street and Station Street. It is bound to the east by the channelised Finlayson's Creek and to the west by a stormwater culvert running parallel to the Cumberland Highway.

A recently completed Council Flood Risk Management Study indicates the majority of the Centre is unaffected by flooding. There is some affectation of a 1% flood on properties to the west of Cumberland Highway and along the eastern edge of the Centre. There are no properties that are unable to obtain flood free access to a street. Refer to Figure 9.

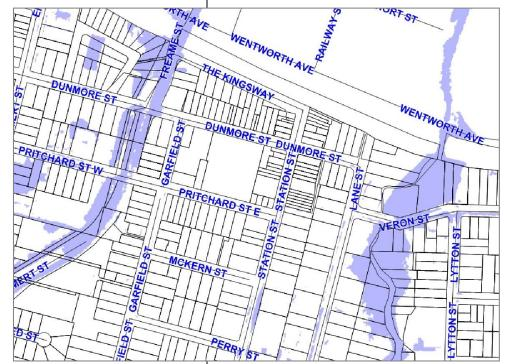


Figure 9: Affectation of a 1% flood

4.4 Planning for Bushfire Protection

The land is not mapped bushfire prone land or is in proximity to land mapped as bushfire prone land.

6 Local Plan Making

6.1 Approval and Referral Requirements

The objective of this direction is to ensure that LEP provisions encourage the efficient and appropriate assessment of development.

Comment

The Planning Proposal does not include provisions requiring the concurrence, consultation or referral of applications. The Planning Proposal does not identify the development as designated development.

RMS and NSW Transport were both formally consulted upon completion of the Draft Strategy in relation to traffic and proposed bypass matters. Both authorities provided written feedback which Council considered prior to adoption of the final Strategy, on which this Planning Proposal is now based. This included Council's traffic

consultant providing further analysis in response to comments received and subsequently an updated report was issued. Refer to Traffic Strategy Modelling report Version 003 dated 22 April 2016 and Bitzios Consulting Letter dated 22 April 2016.

Council has sought specific feedback from the RMS on the full traffic bypass, with comments anticipated in the near future.

Following Gateway Determination, both authorities will be further consulted as part of the exhibition of the Planning Proposal.

6.2 Reserving Land for Public Purposes

The Planning Proposal seeks to reserve land for public purposes, being the Dunmore Street Plaza. This land, on part of the 21 Station Street property (corner site), is shown on the LRA map as *Local Road Widening (SP2)*, and on the Land Zoning Map zoned as SP2 Local Road. It is intended that Council will be the relevant acquisition authority for this land.

The plaza is proposed to extend along part of the southern side of Dunmore Street between Station Street and Garfield Street, comprising that frontage of 21 Station Street as well as part of the property at 42-44 Dunmore Street.

This plaza was identified in the Wentworthville Planning and Placemaking Strategy (sections on 'Structure Plan' and 'Open Space and Public Domain' in particular). The plaza is to provide an outdoor public space with trees, open air seating, opportunities for public art and potentially areas for outdoor dining and/or temporary uses.

The property at 42-44 Dunmore Street is excluded from this Planning Proposal as it is the subject of a separate Planning Proposal (PP_2016_HOLRO_005_00). Under that separate Planning Proposal, the land for the Dunmore Street Plaza has been identified on the Land Zoning Map as SP2(Local Road) and is to be dedicated to Council for this purpose via a Voluntary Planning Agreement with the landowner.

The Planning Proposal seeks to reserve land for public purpose, being the properties of 48-50 and 53 Station Street. This land is shown on the LRA map as local road widening (SP2) and on the land zoning map zoned as SP2 local road. This land reservation is associated with the full (traffic) bypass as resolved by Council on 19 December 2018. Specifically, the land is to enable the reconfiguration of the Station Street / Pritchard Street intersection, and the creation of a new road (segment) to connect Station Street and Lane Street.

The requirement for this land is demonstrated by the

	indicative design for this intersection and the new road segment that facilitate the bypass outcome – refer Figure 13 below. It is intended that Council will be the relevant acquisition authority for this land.
7 Metropolitan Planning	Comment
7.1 Implementation of A Plan for Growing Sydney	The Planning Proposal is consistent with the directions and actions contained in the Plan for a Growing Sydney

2.3.3 Environmental, social and economic impact

Q7: Is there any likelihood that critical habitat or threatened species, populations or ecological communities, or their habitats, will be adversely affected as a result of the proposal?

The Centre is located in a highly modified urban environment utilised by a range of mixed business, retail and entertainment uses. Therefore it is unlikely to contain any critical habitat or threatened species, populations or ecological communities that would impact on the Planning Proposal proceeding.

Q8: Are there any other likely environmental effects as a result of the Planning Proposal and how are they proposed to be managed?

The major environmental effects resulting from this Planning Proposal are listed below and were comprehensively addressed in the preparation of the *Wentworthville Planning and Place Making Strategy*:

- Urban Design and Built Form;
- Traffic and Parking;
- Flooding refer to Table 3 in Section 4.3.

Urban Design and Built Form

Full details of the Centre's future proposed built form is discussed in the *Urban Design and Built Form Modelling Study* prepared by Architectus. In summary, the objectives of the Study were to:

- 1. Produce built form concepts that respond to community vision and economic feasibility, place-making, design and transport considerations with the overall aim to achieve revitalisation and renewal of the Wentworthville Centre;
- Ensure that built form concepts respond to the strategic direction of the centre;
- 3. Ensure that proposed built form concepts can be interpreted and clearly understood by the community; and
- 4. Enable the results/recommendations of the Study to be easily translated into development controls.

The adopted built form scenario provides for a mid-rise height across the Centre with strategic located towers incorporating the following attributes:

- General 8 storey height across the Centre;
- Six (6) storeys along the northern side of Dunmore Street designed to ensure solar access to the linear plaza and shop fronts and to promote outdoor dining;
- A mix of strategically located 12 to 18 storey towers in close proximity of the Wentworthville Rail Station and at gateway locations;
- Additional heights generally to be located where a public benefit is to be provided e.g. public open space and pedestrian linkages;
- Transitioning of height in key fringe locations where they adjoin lower density residential areas;
- Floor space bonuses used to secure public benefits;
- An articulated skyline that reinforces the Centre with increased height located away from surrounding residential neighbourhoods;
- Limited overshadowing of streets and public open spaces;
- Five (5) storey street edge that creates a lower scale street edge with an emphasis on improved pedestrian movement;
- Levels up to 8 storeys to be setback in order to reinforce the street scale and reduce visual impact and overshadowing of upper levels; and
- Sun access controls to achieve a high quality public domain;

Traffic and Parking

A *Traffic and Transport Strategy* prepared by Bitzios Consulting in July 2015 analysed the implications of the urban design modelling and built form options that were prepared to accommodate the renewal of the Centre. Detailed below is a summary of traffic findings:

- The Wentworthville Centre is currently showing signs of congestion-related impacts of through traffic using Dunmore Street with traffic counts estimating between 70-80% of vehicles entering Wentworthville Centre are travelling through the Centre and not stopping.
- The use of Dunmore Street for through trips stems from a lack of direct secondary roads linking Westmead and Parramatta to suburbs to the north, north-west and linking the areas south of the M4 to the north-north-west.
- A high proportion of those travelling from Wentworthville use the train to travel to work (27%), which is relatively high compared to the Sydney average of 14%.
- Traffic modelling indicates the combination of through traffic and new traffic growth will increase travel times within the area 3 fold thereby increasing the level of peak congestion and queueing in Dunmore Street with consequential queuing impacting into Station Street and Pritchard Street.
- Significant traffic calming along Dunmore Street and Station Street showed a 30% shift in traffic from Dunmore Street to Prichard Street in the PM peak but proved ineffective in the AM peak due to the current right turn ban from Dunmore into Garfield.
- Traffic modelling indicates that without any action, traffic within the Centre will get worse over time.
- Subsequently, two bypass options were investigated:

- a 'partial bypass' moving traffic away from Dunmore Street into Garfield Street/Pritchard Street East/ Station Street this would require introducing a 'left in left out' at the intersection of Dunmore Street and Garfield Street and a new set of traffic lights at the intersection of Station Street and Pritchard Street see Figure. 10; and
- a 'full bypass' involving building a new through link from Station Street through to Lane Street this would require the acquisition of a number of properties in the Centre costs of which would exceed funding available under the Section 94 Development Contributions Plan or the proposed Value Capture policy see Figure 11.
- Testing of the 'partial-bypass' provided traffic diversion results that were highly "directional" with effectively 30% to 50% of westbound traffic diverted to the bypass route, as traffic was "forced" onto Prichard Street by the left in/out configuration at Dunmore / Garfield under this concept.
- Travel times were also longer than the full bypass option due to the increased distance required to travel compared to the full bypass. The partial bypass is an effective means of managing westbound traffic but is less effective in managing eastbound traffic compared to the full bypass given the more direct path it provides.
- Constraining through traffic use of Dunmore Street may force some through traffic to Pritchard Street-Garfield Street without formalising this route as a "bypass". Formalising this route as a bypass using mostly its current alignment (the partial bypass concept) at \$1.1M approx. diverts a large proportion of westbound through traffic out of Dunmore Street but does little to discourage eastbound through traffic usage.
- The full bypass, with land resumptions requirements and an estimated cost of \$4.8M is more effective in diverting both directions of through traffic out of Dunmore Street, but at a significant cost.

Review of Bypass Options

In December 2018 Council resolved to proceed with the full bypass option, which is considered to deliver the best traffic and pedestrian outcomes for the centre. The indicative concept diagram (refer Figure 12) identifies the need to acquire six (6) properties to support the full bypass outcome. At its meeting of 19 December 2018 Council resolved to progress with the acquisition of the six identified properties to facilitate the full bypass option in the Wentworthville Centre. These properties have been identified on the LEP Amendment map (LRA) under this Planning Proposal.

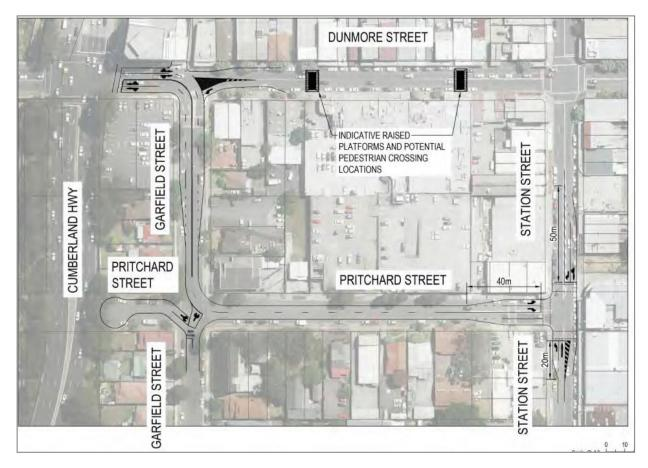


Figure 10: Partial bypass option - as contained in the Planning and Placemaking Strategy (source: Bitzios Consulting)



Figure 11: Full bypass option - as contained in the Traffic and Transport Study (source: Bitzios Consulting)

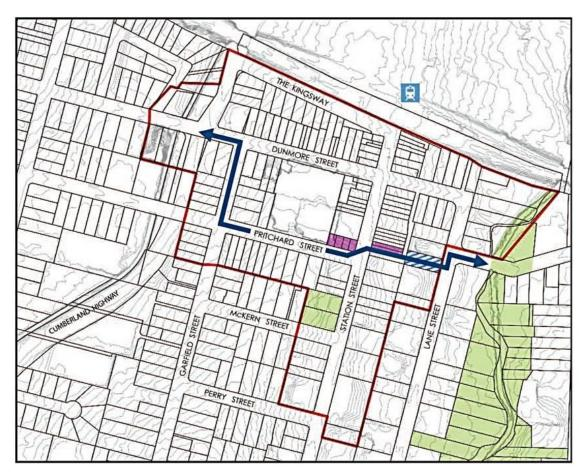


Figure 12: full bypass option - revised concept December 2018 (properties identified for acquisition to facilitate bypass identified in pink). Source – Cumberland Council: Council report of 19 December 2018

Car Parking

The Traffic and Transport Study revealed the current parking rate for commercial/retail uses in Wentworthville Centre is high compared to comparative centres and RMS standards and current rates do not reflect the changing role of the Centre with greater walk up trade or the shift in retail use parking patterns for centres.

This shift is resulting in a greater percentage of multipurpose trips undertaken and a greater likelihood of customers to park centrally to access multiple shops and services.

The Study recommends that current commercial/retail parking rates be amended from 1/20m² – 1/15m² for ground floor commercial and 1/40m² - 1/20m² for above ground commercial to 1/50m² across the Centre. This new rate results in an overall increase in customer parking in the Centre and provides a balance between ensuring an appropriate level of parking across the Centre, economic feasibility, the potential for reduced retail space if parking rates are too high and efficiencies of central parking for multiple trips within the Centre.

Recent changes to SEPP 65 and ADG now require the application of residential parking rates lower than Councils existing DCP for residential flat buildings including apartments in mixed use developments. These new (maximum) rates are considered appropriate for a revitalised Wentworthville Centre and are adopted in the Strategy.

Q9: Has the Planning Proposal adequately addressed any social and economic effects? Economic

An Economic and Development Feasibility Assessment prepared by *Hill PDA* concluded that whilst Wentworthville is located in close proximity to major employment hubs, a number of surrounding retail centres have increased their retail offer drawing trade away from Wentworthville. Consequently, this has influenced the rate of retail vacancies in the Centre and the redevelopment of a number of key sites.

It was also noted that speculation and land banking appears to be occurring within the Centre and dependant on the degree of speculation this could stagnate development on some sites. It is not believed that speculation is occurring within the core of the Centre where revitalisation is most needed, but predominantly in the outer edges of the Centre.

The Hill PDA report confirmed the Centre is experiencing a resurgence in investment and development interest, much of which has being fuelled by the strength of the residential market and the prospect of Council revising its planning controls.

To assist in analysing the development feasibility of the Centre's current planning controls, six (6) hypothetical test sites were examined as to the potential viability for their redevelopment. See Figure 13.

Three development scenarios were tested for each site, namely:

- 1. **Base case -** tested the viability of the existing planning controls, in accordance with Holroyd LEP 2013 and DCP 2013;
- Mid-rise tested a range of FSR's for each site as provided by Council's urban designers and architects -whilst the FSR's under this scenario varied by each test site for urban design reasons, they all exceed the base case for each site – FSR's generally ranged between 2.58:1 and 4.21:1
- 3. **Mid Rise Strategic Height** similar to scenario 2, a range of FSR's were tested for each site as ranging between 2.64:1 and 4.55:1.

The testing identified:

- The hypothetical redevelopment of each of the six test sites under the Base Case (existing planning controls) was not a financially attractive option in the current market;
- Whilst viability was improved with a reduction in car parking rates under the ADG guideline, it was not improved sufficiently to incentivise redevelopment against standard development margins and an Internal Rate of Return (IRR);
- Increases in FSR and building heights improve the viability of development. The larger, less fragmented test sites with respect to ownership generally become viable for redevelopment in the B2 Zone at an FSR exceeding 3:1. An FSR notably in excess of 3:1 would however be required for the redevelopment of these sites should additional public benefits such as open space, community uses and pedestrian passageways be provided;
- Smaller, more fragmented test sites within the Centre generally require an FSR over 3.5:1 to become viable owing to the additional cost of acquisition and amalgamation. In keeping with the point above, additional FSR would be required on these sites to offset the cost of providing open space, pedestrian links or other community benefits as part of the redevelopment of these sites;
- The reduced commercial parking requirement under the ADG guidelines further improves the financial viability within the test sites; and

There is a modest difference between the two rates for residential development with a more significant change in relation to commercial parking requirements which is the primary driver of the change in outcome.

Hill PDA's report concluded the Centre is experiencing properties being purchased on the basis of speculative value and land banking in the hope planning controls will be amended (i.e. zoning, FSR and/or building height). It was subsequently recommended amending current planning controls as detailed below:

- An increase of over 3:1 FSR for appropriate sites;
- An increase in FSR to 4:1 together with a requirement for a minimum lot size for smaller, core fragmented sites within core locations or other sites identified to encourage for amalgamation;
- A reduction in car parking rates to not only support development viability but to encourage public transport usage in such a highly accessible centre;
- The retention of the B2 Local Centre zone to maintain active uses at ground floor and residential on the upper floors yet careful consideration of the need to extend this zone any further than the current boundaries; and
- The investigation of a possible FSR bonus on appropriate sites in exchange for commercial floor space at first floor level and / or onsite provision of open space and/ or onsite provision of a community facility a pedestrian link and / or a financial contribution to Centre amenity / facility improvements.

The controls proposed in the *Wentworthville Planning and Place Making Strategy* balance the need for revitalisation, community visions, appropriate urban design and feasible development.

Sufficient increases in the planning controls have been allocated in the core of the Centre where revitalisation and renewal is most paramount and where the greatest increases in height and floor space will be accommodated as well as public benefits such as public plazas and through site links.

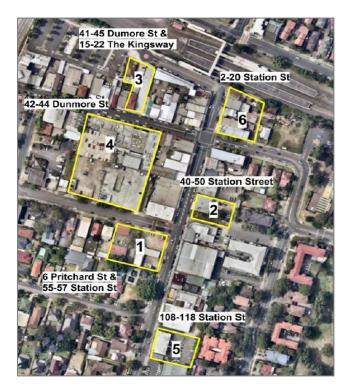


Figure 13: Test sites (source: Hill PDA)

Social

Socially, the Planning Proposal is anticipated to achieve the following community benefits:

- The creation of additional full time and part time jobs and the offering of support to commercial and medically related jobs supporting the adjoining Westmead Health and Education cluster;
- The generation of an increased number of construction jobs over a number of years;
- Increased opportunities for residents to live and work within close proximity to two major employment nodes i.e. Westmead and Parramatta resulting in the potential for reduced travel times and reduced traffic congestion through the use of public transport;
- An increase in public transport usage and access to a variety of services resulting from the colocation of residential apartments and other key services;
- An increase in the mix of retail activity, including a proposed supermarket anchor proposed as part of the Planning Proposal for 42-44 Dunmore Street, Wentworthville, thereby improving the range of shopping options for residents, workers and visitors to the Centre Wentworthville;
- Increased price competition thereby reducing the quantum of 'escape expenditure' from the LGA and Centre.
- Improved sense of safety and security, which according to the community safety audit is lacking due to poor amenity;
- Improved pedestrian environment through new plazas, traffic bypass and through site links.

2.3.4 State and Commonwealth interests

Q: Is there adequate public infrastructure for the Planning Proposal?

The Centre is located in an established urban area with adequate public infrastructure available including water, electricity, gas, telecommunications, sewerage and transport.

It is understood that the State Government is investigating the potential for a new school in the Westmead area, in addition to existing primary and high schools, which may serve children living in the Wentworthville centre.

As discussed in the Strategy, where buildings are proposed to be greater than 8 storeys, value uplift sharing is proposed which will enable the achievement of new public spaces and public domain works, as the benefits of additional development potential are shared with the community.

To achieve this, it is proposed to only permit a height and FSR uplift where Council is satisfied there will be adequate provision for community infrastructure. Refer to Council's adopted Voluntary Planning Agreement (VPA) guidelines which include a policy statement on value sharing.

Future development applications may be required to undertake preliminary investigations to ascertain whether existing services require upgrading, and where applicable, VPAs can be utilised.

The Wentworthville Centre Revitalisation Planning and Placemaking Strategy noted a number of public infrastructure works (actions) to support the growth and redevelopment of the centre. Such works included the expansion of Friend Park, to be achieved with the relocation of the existing childcare centre from this site into the community centre on Lane Street, the provision of new public spaces, to improve cycle routes, and other amenity works. Separate to the Strategy, the current Holroyd Development Contributions Plan recognises the need to expand the existing Wentworthville library and to invest in the Wentworthville Community Centre. The Cumberland Development Contributions Plan, in preparation, will also address the need to upgrade the community centre.

The intention of Council to now progress with the full bypass option for the Wentworthville centre is to better address traffic movements through and around the town centre into the longer term, and also to improve the pedestrian focus of Dunmore Street and the amenity of the Dunmore Street Plaza space.

Contributions to designated State Public Infrastructure

The Gateway Determination issued on 25 May 2018 required the Planning Proposal be updated to ensure satisfactory arrangements are proposed for contributions to designated state public infrastructure.

Designated state public infrastructure is defined as including:

- · State and regional roads,
- · bus interchanges and bus lanes,
- land required for regional open space,
- land required for social infrastructure and facilities (such as land for schools, hospitals, emergency services and justice purposes).

Work is currently underway to investigate a possible Special Infrastructure Contribution (SIC) for the Wentworthville Planned Precinct. As this work is yet to be finalised, the Planning Proposal may seek to include what is known as a satisfactory arrangements provision.

The objective of a satisfactory arrangements provision is to require that satisfactory arrangements for the provision of designated state public infrastructure be provided in the local environmental plan before future development can occur.

Under a satisfactory arrangements provision, development consent may not be granted on land where the clause applies (in this case the Wentworthville town centre) unless the Secretary has certified in writing to the consent authority that satisfactory arrangements have been made to contribute to the provision of designated state public infrastructure. Council will continue to work with the state government to identify what, if any state infrastructure is required as a result of the Planning Proposal. If the state infrastructure improvement, or if it is determined that no state public infrastructure is required as a result of the proposal, the satisfactory arrangements provision may not be required.

A gazetted satisfactory arrangements provision will cease to operate if all or any part of the land is in a Special Contributions Area created by the Minister under section 7.4 of the *Environmental Planning and Assessment Act 1979*.

Q: What are the views of state and commonwealth public authorities consulted in accordance with the Gateway Determination?

The Gateway Determination will nominate public authorities that will need to be consulted. This will be undertaken concurrently with wider community consultation program. All future development applications will be referred to the relevant authorities as required.

The Gateway Determination required, at condition 1 (d), that Council consult with Transport for NSW (TfNSW) and Roads and Maritime Services (RMS) on the Planning Proposal, and to update it in accordance with any comments provided by those authorities.

Council provided the Planning Proposal (version to February 2019) to TfNSW and to RMS on 11 February 2019 for their review and comment.

A combined response from TfNSW and RMS was received by Council on 2 April 2019. In that response the agencies referred to a meeting held with council at which the planning proposal was in conjunction with scoping for the Wentworthville Public Domain Plan and the proposed

Wentworthville bypass route, were discussed as well as the Planning Proposal for 2 Percy Street Auburn.

The response relates that at the meeting "issues to be resolved were identified and an action plan implemented. As such, TfNSW has no objection to the Wentworthville Centre Revitalisation Planning Proposal moving forward to public exhibition."

The issues to be resolved and the implementation action plan relate to the traffic circulation, intersection management, and operation of a reduced traffic scenario for Dunmore Street, that may result from the future public domain plan (in development) and the traffic bypass (when implemented) for the Wentworthville Centre. It should be noted that this plan and bypass are related and will collectively improve community outcomes for the centre and as intended from the overarching revitalisation project. Council has agreed to undertake further traffic remodelling as requested by RMS which relates to the public domain plan and future bypass projects.

Therefore, as Council is undertaking the further modelling as sought by TfNSW / RMS, and as the potential traffic implications from the public domain plan and bypass implementation are separate from and can be addressed independent of the amendments to the LEP being sought under the Planning Proposal, Council believes that the condition imposed by TfNSW / RMS in their comments has been met and so their 'no objection' to proceeding with the planning proposal applies.

Therefore Council has met this condition imposed with the Gateway Condition.

A copy of the combined TfNSW and RMR response is attached.

2.4 MAPPING

All relevant map amendments are provided in the Attachments.

2.5 COMMUNITY CONSULTATION

Public consultation will be undertaken in accordance with the requirements of the Gateway Determination. As a minimum, all documentation will be publicly exhibited for a period of 28 days. The material will contain a copy of the Planning Proposal and relevant maps supported by a written notice describing the objectives and intended outcomes of the proposal, the land to which the proposal applies and an indicative time frame for finalisation of the Planning Proposal.

The consultation process will include, but be not limited to the following:-

- forwarding a copy of the Planning Proposal and the gateway determination to State and Commonwealth public authorities identified in the gateway determination;
- giving notice of the public exhibition in the main local newspaper circulating in Wentworthville (Parramatta Advertiser);
- notifying the exhibition of the Planning Proposal on Council's website including all relevant documentation;
- exhibiting a copy of the Planning Proposal and supporting documentation at Council's Administration buildings and Wentworthville Library;
- notifying all adjoining and surrounding property owners, between Great Western Highway, Wentworthville Station, Cumberland Highway and both eastern and western sides of Lane Street Wentworthville and all whom made a submission to the exhibition of the Strategy.
- a public information session.

Notification will be undertaken in accordance with Council's adopted Planning Proposal Notification Policy.

2.6 PROJECT TIMELINE

It is estimated the respective Holroyd LEP 2013 amendments will be finalised in early 2020.

Tasks	Time frame
Planning Proposal submitted for Gateway Determination	November 2017
Receive Gateway Determination	May 2018
Public exhibition process and consultation commences (8 week consultation period)	between May 2019 and July 2019
Consideration of submissions	August - September 2019
Post exhibition report to Council	October-November 2019
Council forwards final Planning Proposal to Department for notification	December 2019
Notification of LEP amendment	From January 2020

3 ATTACHMENTS

The following documents are provided in support of the planning proposal:

- LEP Maps:
 - Proposed Land Zoning LEP Amendment Map
 - Proposed Floor Space Ratio LEP Amendment Map
 - Proposed Height of Buildings LEP Amendment Map
 - Proposed Design Excellence LEP Amendment Map
 - Proposed Land Reservation Acquisition LEP Amendment Map
- Wentworthville Planning and Place Making Strategy (adopted) October 2017
 Revision 2
- Urban Design and Built Form Modelling Architectus
- Economic Feasibility Hill PDA
- Place Audit Place Partners
- Traffic and Transport Study

 Bitzios Consulting
- Traffic Strategy Modelling Bitzios Consulting
- Traffic Strategy Modelling P2123 Version 003 dated 22 April 2016 Bitzios Consulting (Updated)
- Bitzios Consulting Letter Ref P2123.00L dated 22 April 2016
- Council Reports and Minutes
 - Wentworthville Centre Planning and Place Making Strategy Exhibition Submissions and Planning Proposal Request – Cumberland IHAP meeting 13 July 2016 (C008/16)
 - Wentworthville Centre Planning and Place Making Strategy Exhibition Submissions and Planning Proposal Request – Cumberland Council meeting of 3 August 2016 (063/16)
 - Wentworthville Town Centre Bypass Cumberland Council meeting of 19 December 2018 (C12/18-264)
- Response from Transport for NSW and RMS (combined response) dated 2 April 2019.