

Toowoon Bay

Swadling Reserve Service Rd, Toowoon Bay

A protected bay surrounded by reef, providing calm water for swimming. A shared pathway links the carpark to the beach, and toilets, cafe and kiosk at the surf club.

Path links parking,

beach, toilet, cafe

Play space and picnic

area across the road

- Patrolled
- Accessible parking
- Beach matting and wheelchairs
- Accessible toilets




Image Accessible beach matting running across the sand in front of a line of parked cars with houses in the background.

Canton Beach

Beach Pde, Canton Beach

A lake beach on the foreshore of Tuggerah Lake. A calm and shallow beach, perfect for swimming and water sports. Accessible toilets and a play space are located at the northern end. Shops are across the road. A flat, grassed area runs the length of the beach.



Image A stretch of sand on the foreshore at Canton Beach.

- Unpatrolled
- Accessible parking
- Accessible toilets
- Path links parking, beach, toilets, play area and seating
- Cafe across the road



天

Accessible Beaches Central Coast



Beach Matting and Beach Wheelchairs

Beach Matting

During the patrol season (September to April) beach matting is installed at Toowoon Bay, Umina Beach, Ocean Beach and Terrigal Beach. This provides a stable surface for people with disability and limited mobility to access the shoreline.

These beaches were chosen because erosion is low to moderate and they are relatively flat. During patrol off-season (May to August) only Toowoon Bay has permanent beach matting due to its protected location. At times Council may remove matting due to storm

events that affect this beach.

Beach Wheelchairs

Council has a suite of beach wheelchairs available for free hire to residents and visitors at selected patrolled beach locations. Refer to the online booking form for listed beaches.

There are 3 models of beach wheelchair. Hire can be arranged onsite with a lifeguard, but we recommend booking online using the QR code to ensure the preferred model of beach wheelchair is available.



For Information and to Book a Wheelchair

Key to the symbols used



TOILET

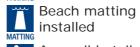
MLAK LOCK

PLAY

Beach patrolled by lifeguards (see QR code on map) Beach wheelchairs available



Accessible parking at location or nearby



installed Accessible toilet at location

or nearby



Water filling station at location or nearby

Seating at location

Master Locksmiths
Access Kov (At)

or nearby

or nearby

Playground at location



Bus stop is within 500m walk

This brochure is an outcome of Central Coast Council's Disability Inclusion Action Plan 2021-2025 in consultation with the Access and Inclusion Reference Group. **Disclaimer:** The information presented is correct as of 1st December 2022. www.centralcoast.nsw.gov.au



Patonga Beach

Patonga Dr, Patonga

Patonga Beach fringes a small coastal village. It is calm and protected. Some shade is afforded by pines with minimal seating on the main beach. A shared path links the carpark and beach, with a shop and restaurant across the road.

A picturesque beach with a shared path linking parking, toilets,

seating and play area. A store, cafe and restaurant are adjacent

and across the road. The southern end is calm and protected



Image Shaded seats and shared pathway adjacent to parking.

Pearl Beach

Pearl Pde, Pearl Beach

- Unpatrolled
- Accessible parking
- Accessible toilets north end of beach
- Path alongside carpark, linking to public wharf
- Shop accessible via footpath across road
- More seating at northern end of beach



Ocean Beach

The Esplanade, Umina

The northern continuation of Umina Beach. A protected beach with an off-leash area. A shared pathway links the carpark, surf club, kiosk and beach. There are grassed areas, cafes and a small playground.

- Patrolled
- Accessible parking
- Beach matting and wheelchairs
- Accessible toilets

 Path links parking, beach, toilet, playground and seating

EP PARKING

MATTING

ET TOILET

PLAY

Water filling station



Ettalong Beach

The Esplanade, Ettalong

Image Ettalong Beach with a sandstone wall in the foreground.

Avoca Beach

Avoca Dr, Avoca Beach

continues on to the wharf and ferry to Palm Beach. Unpatrolled

A calm and protected stretch of beach. A wide, shared pathway

areas, seating, play areas and a restaurant and kiosk. The path

A popular beach for swimming and surfing. There is a grassed

the carpark to the beach, toilets, kiosk and cafe. There is an

off-leash area at the northern end of the beach.

picnic area with bbgs and a playground. A shared pathway links

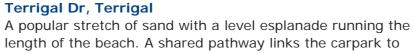
at the southern end links to parking, toilets, shaded grass

- Accessible parking
- Accessible toilets
- Path links parking, beach, toilet, playground and seating
- Continuous pathway to town centre
- Water filling station



Image Accessible beach matting running across the sand towards the shoreline from an entrance path at Ocean Beach.

Terrigal Beach



accessible toilets and a cafe at the surf club. Outdoor showers are accessible on the esplanade. The town centre is across the road.

- Patrolled
- Accessible parking
- Beach matting and wheelchairs
- Accessible toilets

- Path links parking, beach, surf club toilet and cafe, and seating
- Water filling station



Image The rockpool and southern end of Avoca Beach.



- Accessible parking
- Beach wheelchairs
- Accessible toilets
- Path links parking to beach, toilet, kiosk playground and seating
- Water filling station





ET TOILLET

The Entrance Ocean Baths



PARKING
TOILET
SEATING

TOILET



Concrete and rock ocean pools, linked by a concourse with ramps. Patrolled and perfect for calm swimming, with an olympic pool for laps, a wading pool and an intermediate pool. Accessible change rooms and showers.



Image The ocean baths with ramp ◆ Free entry and concourse at The Entrance.



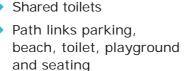
- Accessible parking
- Beach wheelchairs
- Accessible toilets
- Path links pools, toilet, changerooms and seating
- Permanent shade fixtures

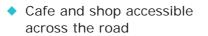


ET TOILET

with an ocean pool. The northern end can have hazardous surf. Unpatrolled Accessible parking







Water filling station



Umina Beach

Image Shaded seating adjacent

to parking with access to beach.

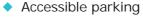
Sydney Ave, Umina

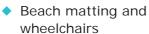
A protected beach with an off-leash area at the southern end. A shared path links the carpark, surf club, kiosk and beach. There are generous grassed areas, bbgs and seating and the Peninsula Recreation Precinct with cafe is across the road.

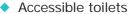


Image Accessible beach matting on the sand at Umina Beach.









- Path links parking, beach, toilet, seating and recreation precinct
- Water filling station





Image A concrete access ramp leads down from Terrigal esplanade to accessible beach matting and the beach.